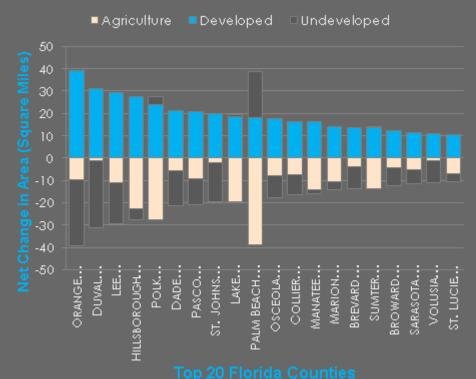
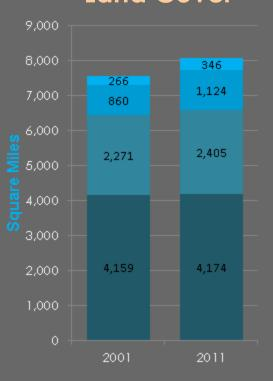
Florida: A Decade of Growth in the 21st Century

Land Cover Changes From 2001 to 2011



Area of Developed Land Cover

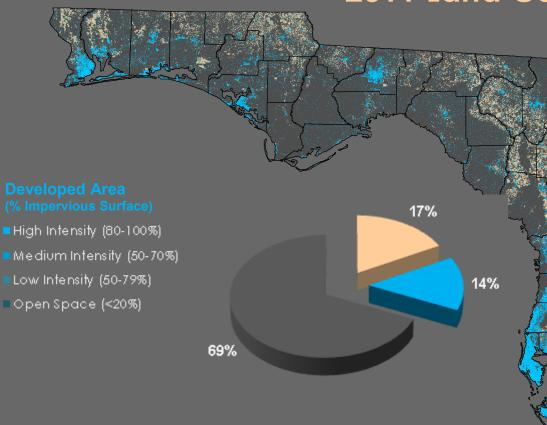


2011 Land Cover

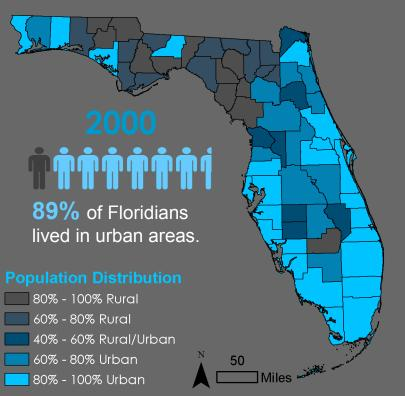
Agriculture

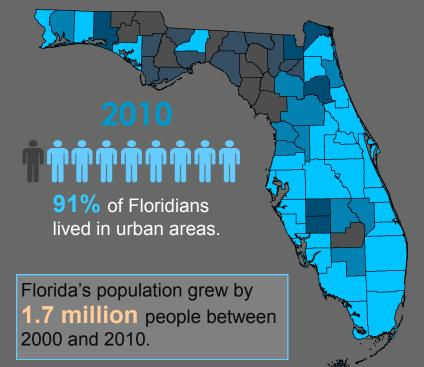
Developed

Undeveloped



Population Distribution: Urban vs Rural





Land Cover Classification System

Undeveloped

Deciduous Forest

Evergreen Forest Mixed Forest

Shrub/Scrub

Grassland/Herbaceous

Sedge/Herbaceous

Woody Wetlands

Emergent Herbaceous Wetlands

Open Water

Developed

Developed, Open Space

Developed, Low Intensity
Developed, Medium Intensity

Developed, High Intensity

Agriculture

Barran Land

Pasture/Hay Barran Land



The following datasets were obtained March 2016.

- Land Cover Datasets | Multi-Resolution Land Characteristics Consortium (MRLC). National Land Cover Database. NLCD2001 & NLCD2011. http://www.mrlc.gov/
- Population Statistics | US Census Bureau. American FactFinder. 2000 SF1 & 2010 SF1. http://factfinder.census.gov/
- County Boundaries | Southwest Florida Management District. statecounties. http://www.swfwmd.state.fl.us/data/